Canadian Arctic Ocean Science Plan 2011

Arctic Science Summit Week
AOSB/PAG
Korea, March 2011

Robert Fudge
Director, National Centre for Arctic Aquatic Research Excellence (NCAARE)
Fisheries and Oceans Canada



Canadian Arctic Science Drivers

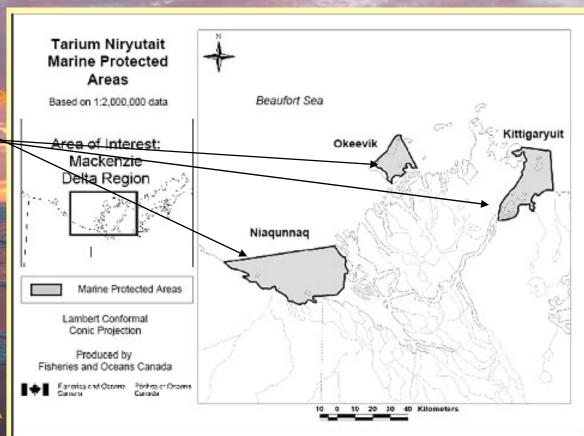
SCIENCE PRIORITIES

- Ecosystem Science
- Climate Change
- Sea-ice status and change studies
- Freshwater inputs and fluxes through the Arctic
- Emerging Fisheries
- Subsistence Fisheries
- Marine Protected Areas Beaufort Sea, North West Passage
- Oil & Gas Industry Exploration
- UNCLOS program seismic and multi-beam
- Canadian High Arctic Research Station (in Cambridge Bay)




Canadian Arctic Marine Protected Area (MPA)

- Announced Aug 26, 2010
- Three areas in Mackenzie
 Delta Region
- Total of 1800km2
- The purpose of Tarium
 Niryutait MPA is to
 conserve and protect the
 marine ecosystem and
 protect biological
 resources within the MPA

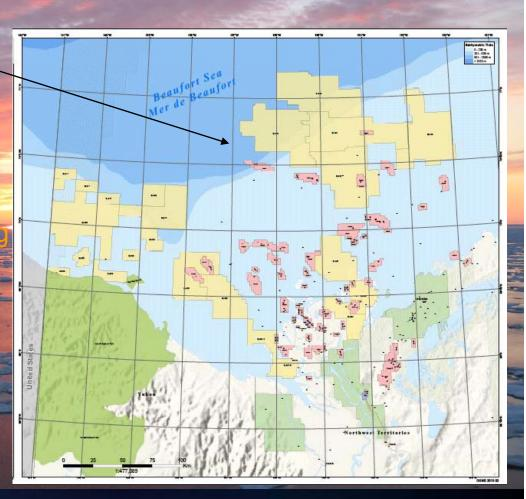






Beaufort Sea Exploration/Development

- Lease holdings in Beaufort Sea
- Evaluating Oil Potential exploration ramping up
- Government and Industry working together to gather environmental data and assess risk
- **Beaufort Regional Environmental** Assessment (BREA) – 5 year Indian and Northern Affairs Canada (INAC) program to address EA





Canadian Priorities in Arctic Ocean Science

Canadian High Arctic Research Station

- Announced on August 10, 2010 that the new Canadian High Arctic Research Station will be located in Cambridge Bay, Nunavut.
- \$2M was allocated to a feasibility study to establish preliminary analysis on costs and operational functionality.
- \$18M was allocated to the design phase (e.g., detailed costing, scheduling and specifications)
- Construction begins in 2-3 years
- Science priorities investigated





Canadian Arctic Ocean Science Program - 2011

2011 Programs:

- Canada's Three Oceans Turbo
 - CCGS Louis S. St-Laurent St. John's to Cambridge (Jul 09 to 21)
 - CCGS Sir Wilfrid Laurier Victoria to Barrow (Jul 08 to 20)
- Joint Ocean-Ice Study (JOIS)
 - CCGS Louis S. St-Laurent (30 day Science Program) Cambridge to Canada Basin (Jul 21 to Aug 18)
- AIM (Arctic Ice Monitoring) / MGH (Mackenzie Gas Hydrate)
 - CCGS Sir Wilfrid Laurier Cambridge Bay, Nunavut to Nome, Alaska (Sept 25 to Oct 9)

Canadian Arctic Ocean Science Program - 2011

2011 Programs:

- UNCLOS Continental Shelf Mapping/Seismic program
 - CCGS Louis S. St-Laurent (42 days) working with USCG Cutter Healy in Makarov Basin and Sever Spur area (Aug 18 to Sept 29)
- ArcticNet
 - CCGS Amundsen (Jul 17 to Nov 3)
- Hudsons Bay Moorings
 - CCGS Pierre Radisson (Jul 5 to Aug 9 and Sept 9 to 20) IML
 - CCGS Pierre Radisson (Jul 9 to Aug 19) BAYSYS ArcticNet
- Barrow Strait Program
 - CCGS Des Groseilliers Barrow Strait (Aug 2 to 11)

Canada's Three Oceans (C3O) - East

CCGS Louis S. St-Laurent
July 9 to 21

- XCTD's 4 times daily,
 Wildlife observations
- Leg 1: St John's –
 Resolute July 9 -16
 - 3 science berths
- Leg 2: Resolute Kugluktuk July 16 -21
 - Will be a science/policy workshop Arctic science
 - Science underway



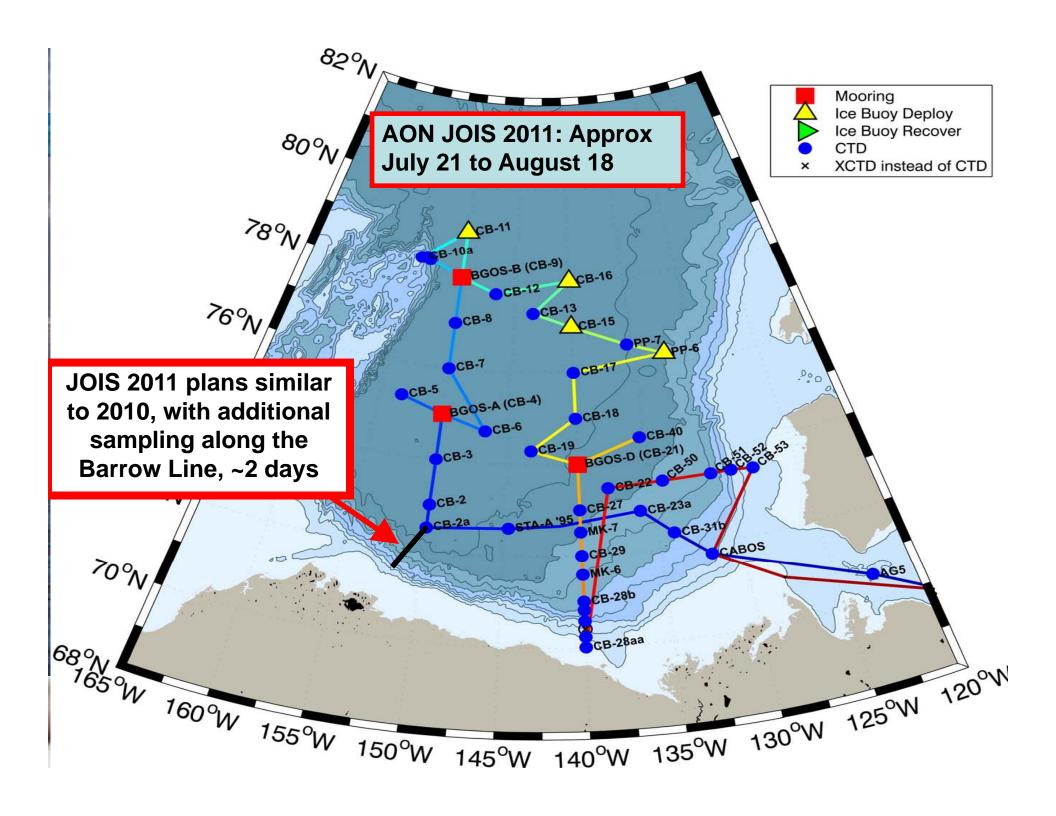




AON/Joint Ocean Ice Study (JOIS)

- The Beaufort Gyre in the Canadian Basin is the largest freshwater storage reservoir of the Arctic, however its variability and influence on circulation and the export of freshwater to the global ocean is still poorly understood.
 - 2003 Joint Ocean Ice Study (US/Can/Japan)
 - > 2005 to 2009 Beaufort Gyre Environmental Program
 - 2010 to 2014 AON Continuing the Beaufort Gyre Observing Program
 - Successful Collaboration between Fisheries and Oceans Canada, the US National Science Foundation and Woods Hole Oceanographic Institute





Arctic Ice Monitoring

CCGS Sir Wilfrid Laurier

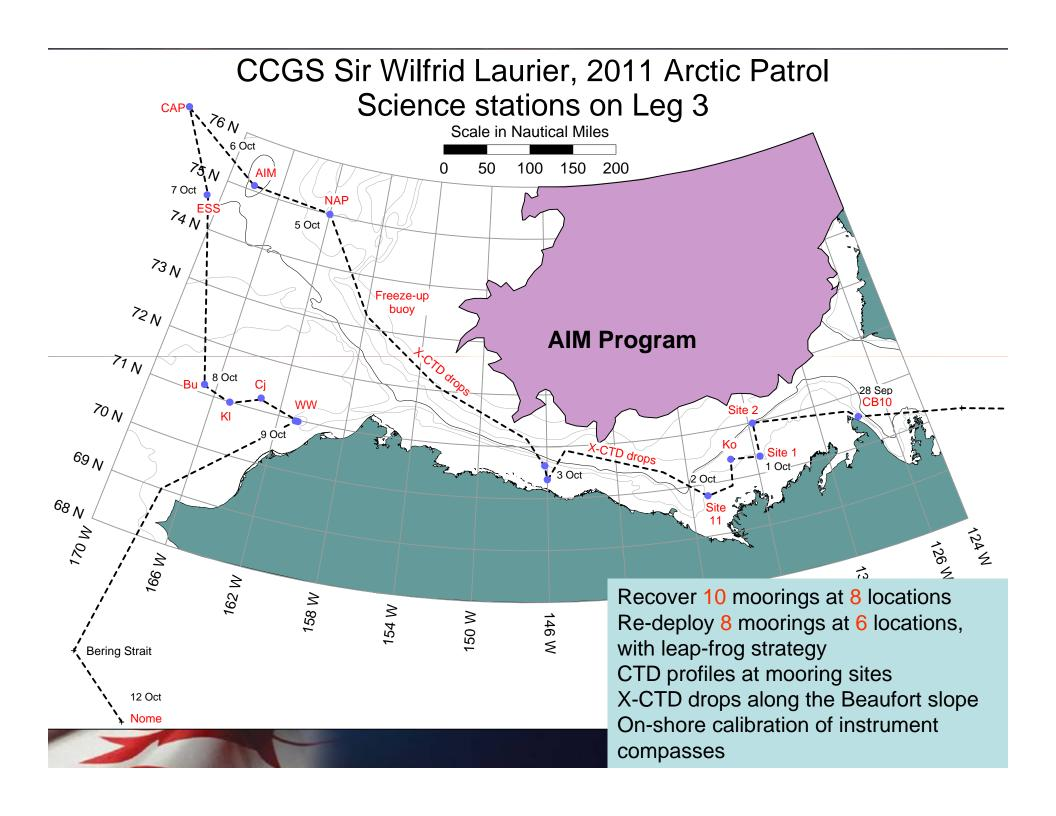
Cambridge Bay, NU to Nome, AK Sept. 25 to Oct. 9, 2011

- To measure the physical properties of sea ice and the upper-ocean waters.
- This investigation addresses environmental concerns of climate change, ocean variability and maritime safety

Main objectives of the expedition:

- Mooring recovery, service and re-deployment
- Mapping of selected properties of seawater (e.g., temperature, salinity, chlorophyll fluorescence, dissolved O2, CO2, and CH4)
- Investigating Gas Hydrates
- Ice Thickness Monitoring Hazard Assessment





UNCLOS - Continental Shelf Seabed Mapping

CCGS Louis S. St-Laurent & USCG Cutter Healy


Aug 18 to Sept 29

Successful seismic surveys

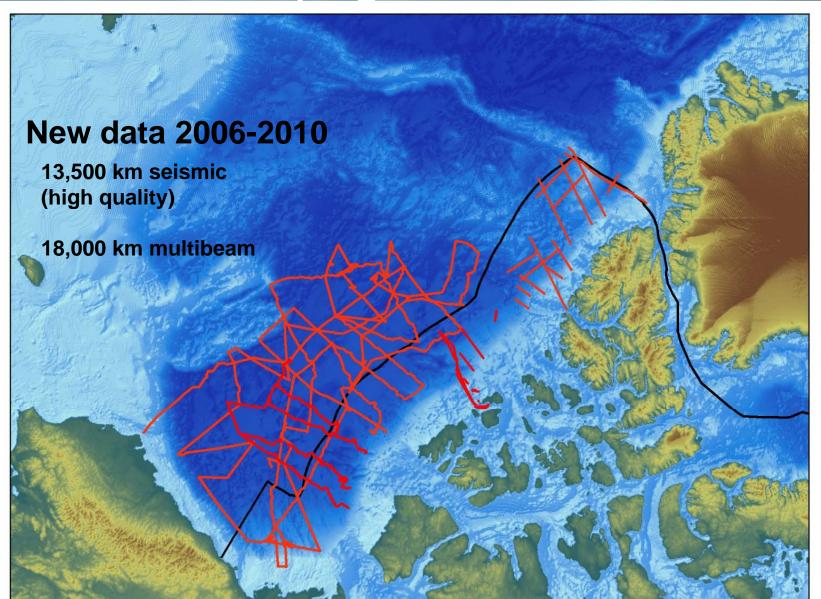
- Collected 13,500 km of seismic data (very good quality)
- Covered most of the extended area

Joint operations with US in 2008, 2009 and 2010

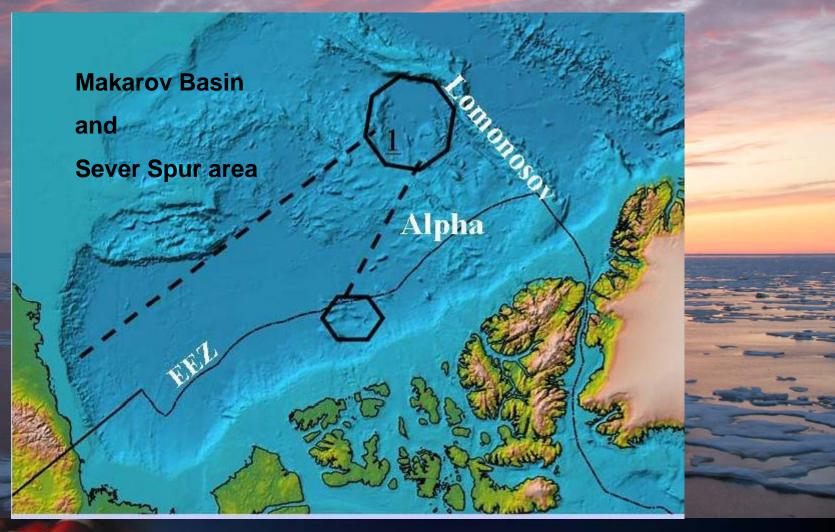
- able to collect seismic under heavy ice conditions (up to 84)
- first seismic data in northern Beaufort Sea:
- Large quantities of sediments in entire Beaufort Sea
- Fourth joint survey with US planned for 2011
- Extensive use of AUV's



Status of UNCLOS program after 2010 field season



General UNCLOS survey area for 2011



Canada

ArcticNet

CCGS Amundsen

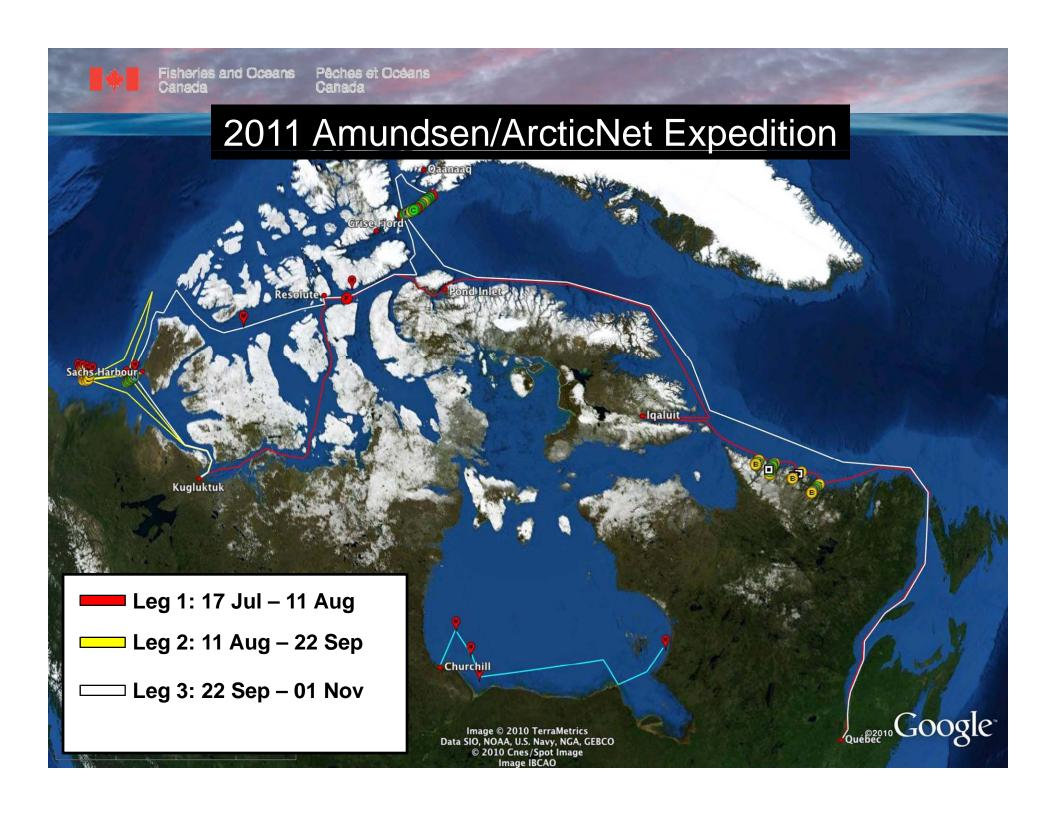
July 17 to November 3, 2011

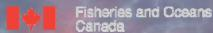
• To study on a long-term basis how climate induced changes are impacting the marine ecosystem, contaminant transport, biogeochemical fluxes, and exchange processes across the ocean/sea ice/atmosphere interface in the Canadian Arctic Ocean.

Science activities

Mooring deployments, oceanographic and biological sampling

Canada





Hudson Bay Mooring Programs - IML

CCGS Pierre Radisson

- This program is an assessment of vulnerability to climate change and adaptation of Marine Infrastructures in Nunavik.
 - Study of the Water Level in Nunavik 2008-2011

2010 Science activities

 Retrieved two moorings in the deep water in Hudson Strait and Regent Inlet (Lancaster Sound)

2011 Science activities (July 18 to 24)

- Deployment of two moorings in Hudson Strait
- Deployment of three hydrophones to monitor whale movements
- Recovery of CHS tide gauges moored two years ago



Hudson Bay Mooring Programs - BAYSYS

CCGS Pierre Radisson

Hudson Bay System Study (BaySys) – Sept 9 to 19

- One of four Integrated Regional Impact Studies (IRIS) supported by ArcticNet
- The BaySys mooring and sampling program was initiated in 2005
- Main objective is to service 4 moorings in Southern Hudson Bay
- Basic sampling (CTD casts + plankton net tows) will also be carried out at mooring sites





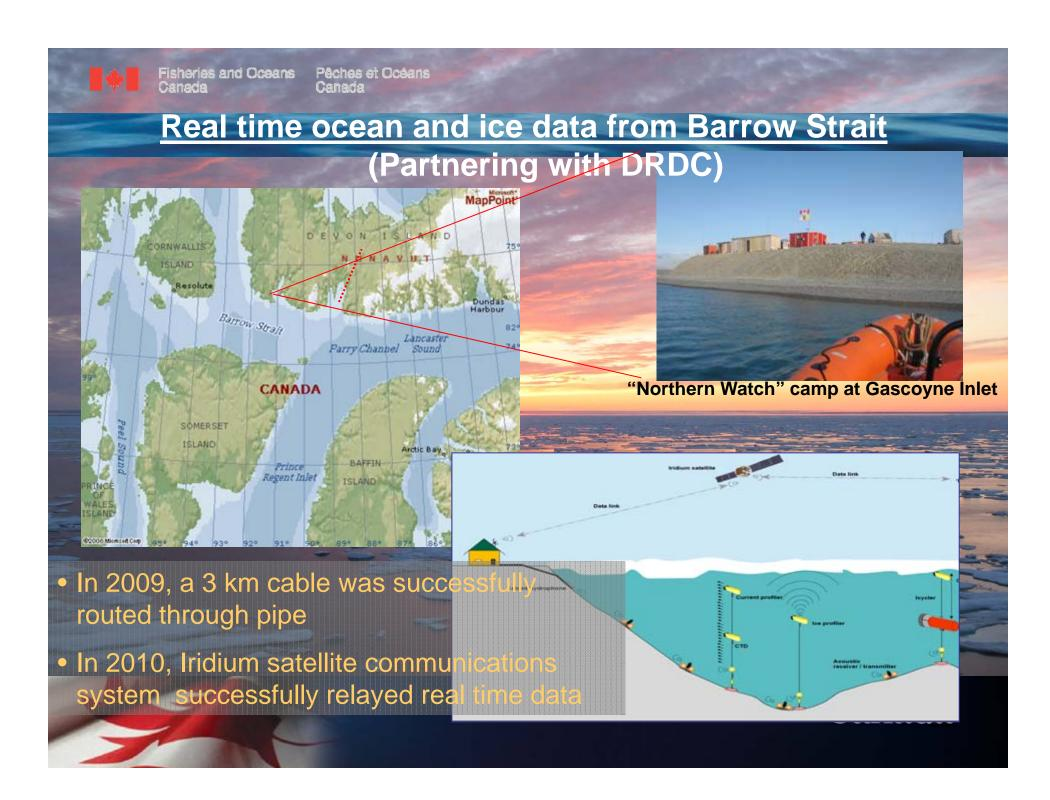
Barrow Strait Throughflow

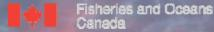
Barrow Strait

- Time series of freshwater transport (12 years)
- A reduced array of moorings was deployed to extend the time series through to the summer of 2011
- Progress was made in the development of a real time ocean data monitoring system









Plans for 2011 Barrow Strait Work

CCGS Des Groseilliers

August 02 to August 11, 2011

- Recover 5 moorings at 091° W in Barrow Strait
- Deploy 2 or 3 moorings at the Southerly si
- Along eastern Barrow Strait line at ~091°
 - Complete 17 CTD stations
 - Take water samples for biological and chemical analysis
 - Collect zooplankton samples
- Deploy a 5 km extension to the underwater cable at Gascoyne Inlet and an instrumented mooring near the offshore end of the cable



